

Climate Change Service

Status Update

Jean-Noël Thépaut, Dick Dee, <u>Joaquín Muñoz-Sabater</u>





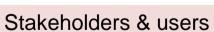


Integrity of Service User requirements from EU Member States, ESA, EUMETSAT, EEA, WMO..

Climate Data Store

Sectoral Information System















C3S - Development timeline

Stage 0/I - Proof of Concept/Pre-Operational

Stage II - Operational ~20 ECVs, ~5-6 Sectors

Stage III - Operational ~30 ECVs, ~10 Sectors

2014 2015 2016 2017 2018 2019 2020 2021

Stage 0/I Stage III Stage III









Climate Data Store Content



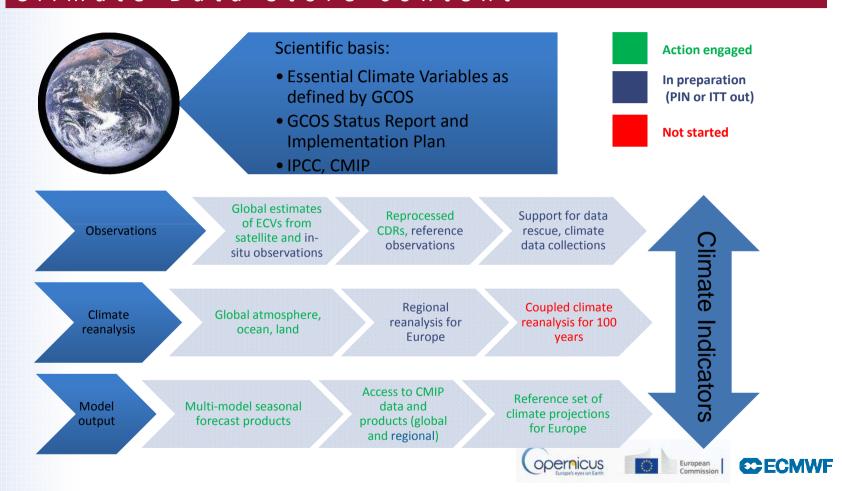






Change

Climate Data Store content





ECV products for CDS

Initial set of ~ 30 ECVs planned for stages II and III



Products will become available via the CDS during 2017/2018

Additional/alternative ECV products to follow (e.g. NOAA CDRs, GPCP, ...)

C3S_312a	ECV products from observations	9 contracts, 12 ECVs	Started 2016Q4
C3S_311a	In situ observations (Lot 4)	High-resolution ECV products for Europe	Likely start 2017Q1
C3S_312b	ECV products from observations	Additional 8-10 ECVs	ITT in preparation
ERA5	Global atmospheric reanalysis	Atmosphere, land, sea state	Started 2016Q1
ORA5	Global ocean reanalysis	Ocean, sea ice	Complete









Status for Atmospheric ECVs

					1		
	GCOS	C3S					
	Status	Technical	CDS	Reanalysis	Observations		
	Report	Annex					
Atmosphere (surface)							
Air temperature	4.3.1	Stage III	2017	ERA5	C3S_311a		
Wind speed and direction	4.3.2	Stage II	2017	ERA5	C3S_311a		
Water vapour	4.3.3	Stage II	2017	ERA5	C3S_311a		
Pressure	4.3.4		2017	ERA5	C3S_311a		
Precipitation	4.3.5	Stage II	2017	ERA5	C3S_311a		
Surface radiation budget	4.3.6	Stage II	2017	ERA5			
Atmosphere (upper air)							
Temperature	4.5.1		2017	ERA5			
Wind speed and direction	4.5.2	Stage II	2017	ERA5			
Water vapour	4.5.3		2017	ERA5			
Cloud properties	4.5.4	Stage II	2017	ERA5			
Earth radiation budget	4.5.5	Stage II	2017	ERA5			
Atmosphere (composition)							
Carbon dioxide	4.7.1	Stage II	2017		C3S_312a		
Methane	4.7.2	Stage II	2017		C3S_312a		
Other long-lived greenhouse gases	4.7.3	Stage III	2018		C3S_312b		
Ozone	4.7.4	Stage II	2017	ERA5	C3S_312a		
Aerosol	4.7.5	Stage II	2017		C3S_312a		



Not yet included:

- Existing ECV products (e.g. NOAA CDRs, CM-SAF products, GPCP, ...)
- Regional reanalysis products









Status for Oceanic ECVs

	GCOS	C3S					
	Status	Technical	CDS	Reanalysis	Observations		
	Report	Annex					
Ocean (physics)							
Sea surface temperature	5.3.1	Stage II	2017	ORA5	C3S_312a		
Subsurface temperature	5.4.1	Stage II	2017	ORA5			
Sea surface salinity	5.3.2		2018	ORA5			
Subsurface salinity	5.4.2	Stage III	2018	ORA5			
Sea surface currents	5.3.6		2018	ORA5			
Subsurface currents	5.4.3	Stage III	2018	ORA5			
Sea level	5.3.3	Stage II	2017	ORA5	C3S_312a		
Sea state	5.3.4		2018	ERA5			
Sea ice	5.3.5	Stage II	2017	ORA5	C3S_312a		
Ocean surface stress	NEW		2018	ORA5			
Ocean surface heat flux	NEW		2018	ORA5			
Ocean (biochemistry)							
Inorganic carbon	NEW		2018		C3S_312b		
Ocean colour	5.3.7	Stage II	2018		C3S_312b		









Status for Terrestrial ECVs

	GCOS Status Report	C3S Technical Annex	CDS	Reanalysis	Observations
Land (hydrology)	•				
Lakes	6.3.4	Stage III	2018		C3S_312b
Soil moisture	6.3.16	Stage III	2017	ERA5	C3S_312a
Land (cryosphere)					
Snow	6.3.5	Stage II	2017	ERA5	
Glaciers	6.3.6	Stage II	2017		C3S_312a
Ice sheets and ice shelves	6.3.7	Stage II	2018		C3S_312b
Permafrost	6.3.8	Stage III	2018		C3S_312b
Land (biosphere)					
Albedo	6.3.9	Stage II	2017		C3S_312a
Land cover (including vegetation type)	6.3.10	Stage III	2018		C3S_312b
Fraction of absorbed photosynthetically	6.3.11	Stage II	2017		C3S_312a
Leaf area index	6.3.12	Stage III	2017		C3S_312a
Fire	6.3.15	Stage II	2018		C3S_312b









Change

Climate Data Store: Reanalyses

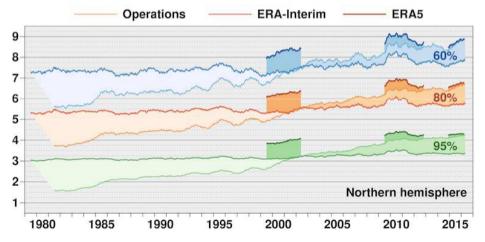
ERA5 global reanalysis:

- Atmosphere/land/wave parameters
- 31 km global resolution, 137 levels
- Hourly output from 1979 onward
- Based on IFS Cy41r2 (March 2016)
- Using improved input observations
- Ensemble data assimilation
- Providing uncertainty estimates

Regional reanalysis:

- European + Arctic domains
- Higher spatial resolution
- Workshop organised 2016 Q2
- Competitive call issued 2016 Q4, bids under evaluation













ERA5: Data release schedule

ERA5 release plan:

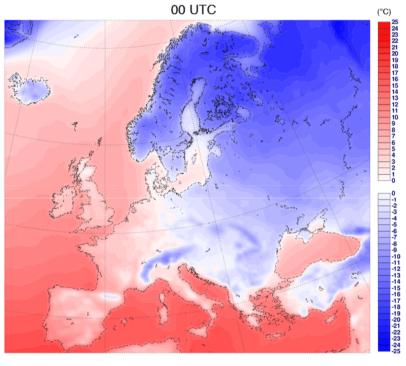
Nov 2016 Test data (Jan-Feb 2016)

Apr 2017 Hourly data from 2010 - 2016

May 2017 **Daily updates at short delay**

Apr 2018 Complete from 1979 onward

Reanalysis is now an operational service provided by ECMWF



ERA5 hourly temperatures for January 2016

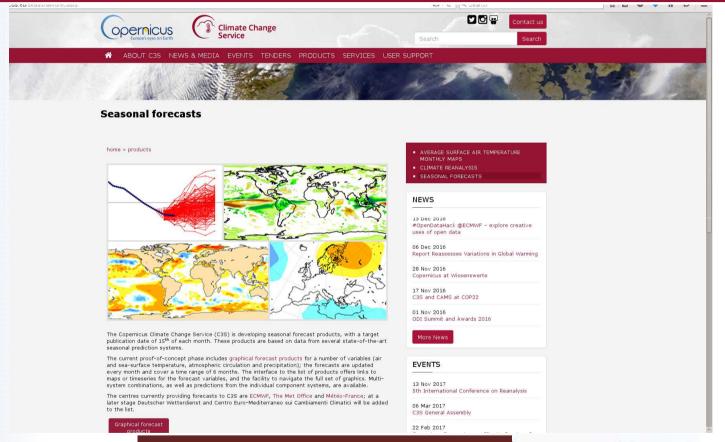






Change

Seasonal forecasts- first release 12/2016



http://climate.copernicus.eu/seasonal-forecasts









Seasonal forecasts - content

Variables:

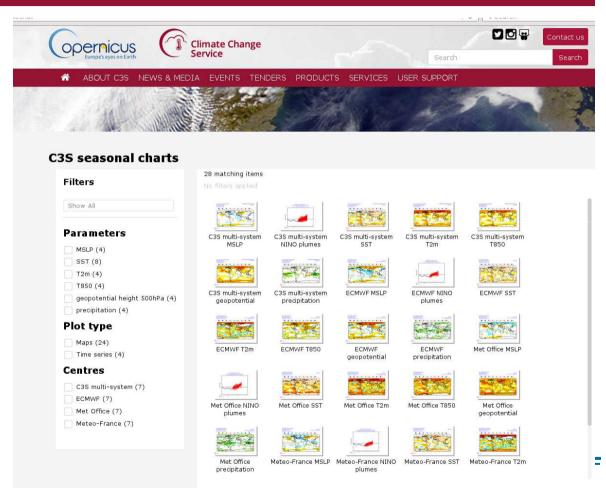
- sea-level pressure
- geopotential height
- precipitation
- air temperature

Type of plots:

- maps:
 - o global
 - o pre-defined regions
- time series

Publication schedule:

- monthly updates
- published on each 15th





Climate Data Store

Infrastructure and toolbox









CDS infrastructure and toolbox

CDS infrastructure (Telespazio UK): alpha version Jan 2017, beta version summer 2017 CDS toolbox (B-open, IT): incremental until 2019

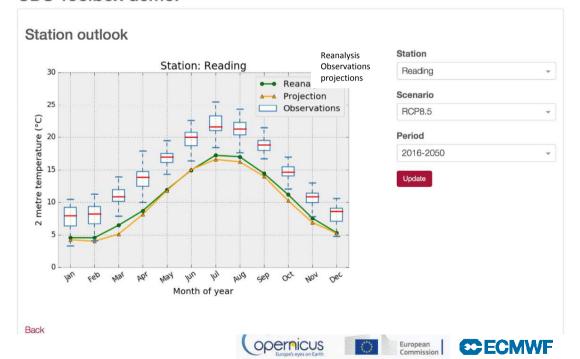
Technical challenges:

- Diversity of users
- Diversity of data sets
- Very large data volumes
- Data residing at different locations
- > Interoperability, efficiency
- User-defined workflows
- Variety of presentation methods
- Need for interactivity
- Access via API
- > User management
- Performance monitoring



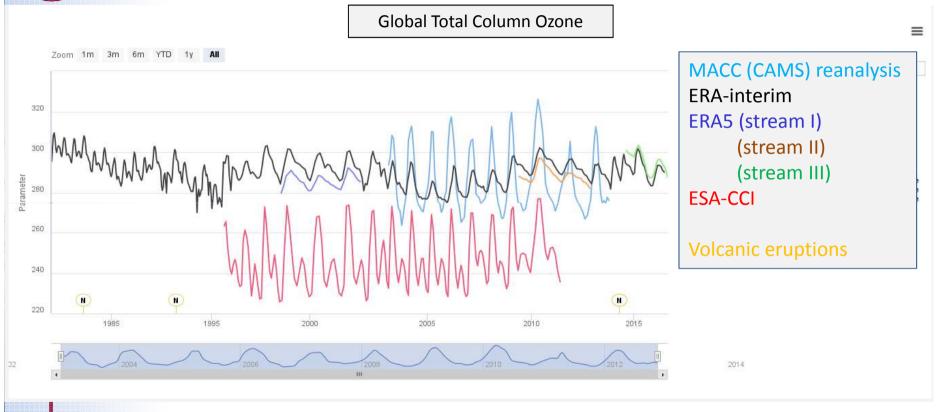


CDS Toolbox demo.





CDS toolbox: Climate Monitoring Facility











Sectoral Information System









<u>Sec</u>toral <u>Information</u> System

WHAT WILL THE INFORMATION BE USED FOR?

The wealth of climate information will be the basis for generating a wide variety of climate indicators aimed at supporting adaptation and mitigation policies in Europe in a number of sectors. These include, but are not limited to, the following:



ENERGY





HEALTH















TRANSPORT

C3S WILL DELIVER SUBSTANTIAL **ECONOMIC VALUE TO EUROPE BY:**



INFORMING

POLICY DEVELOPMENT TO PROTECT CITIZENS FROM CLIMATE-RELATED HAZARDS SUCH AS HIGH-IMPACT WEATHER EVENTS



IMPROVING

PLANNING OF MITIGATION AND ADAPTATION PRACTICES FOR KEY **HUMAN AND SOCIETAL ACTIVITIES**



PROMOTING

THE DEVELOPMENT OF NEW SERVICES FOR THE BENEFIT OF SOCIETY



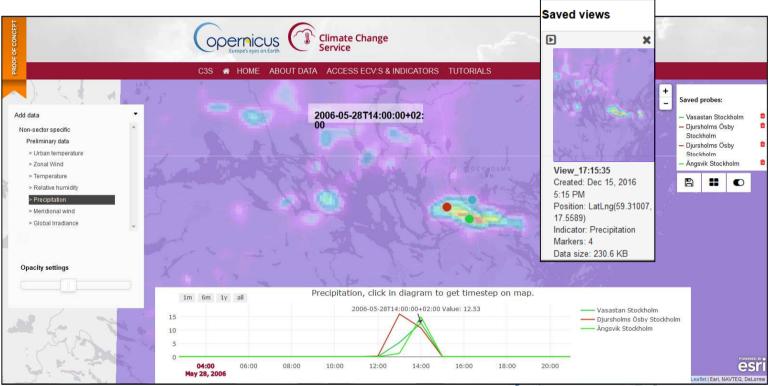






Urban SIS - a climate service for European cities

Access, view and download climate - air quality - hydrological ECV data and impact indicators on the urban scale (1x1 km², hourly), for historical and future 5-year periods









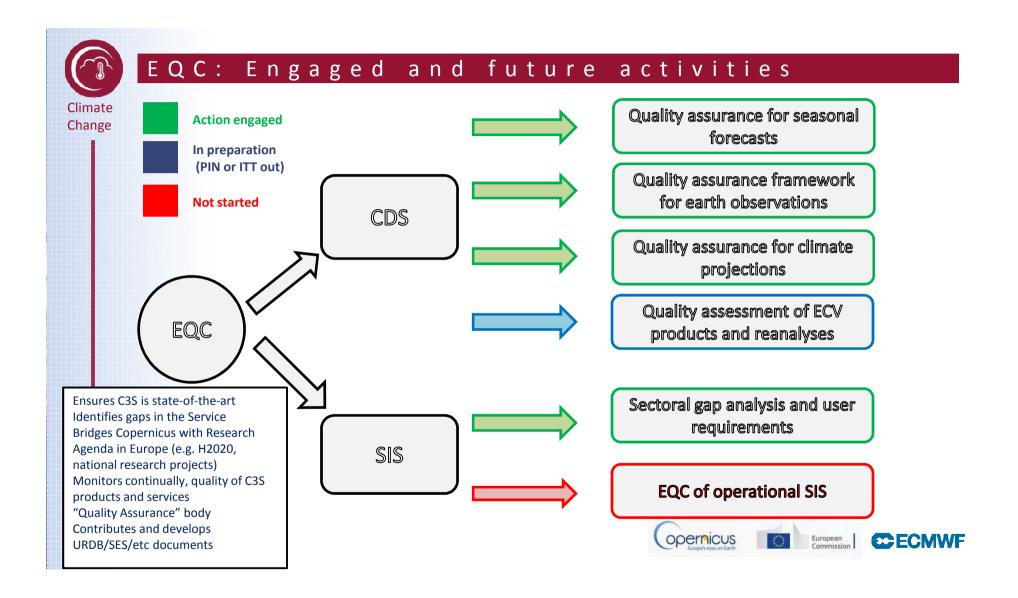


Evaluation and Quality Control











CDS Evaluation & Quality Control

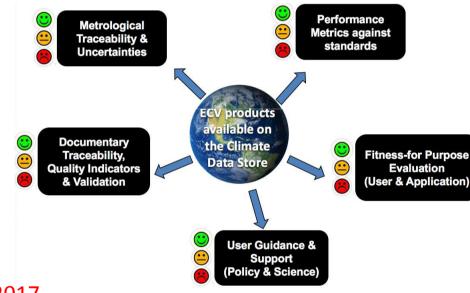
C3S_51 Lot 2: **ECV products derived from observations**Contract started 2016Q4

C3S_511: Quality assessments of ECV products

- Single-product assessments
- Multi-products assessments
- Thematic product assessments

ITT has been published

Deadline for proposals: 14 March 2017











Outreach & Communication









Events

Event	Date	Location	C3S contribution
SIS workshop	17-19 October 2016	Hampshire, UK	Presentations, workshops
Open Data Institute Summit 2016	1 November	London, UK	Expo stand, branding, sponsoring
GEOXII	9-11 November	St. Petersburg, Russia	Expo stand, posters, video,
COP22	7-18 November	Marrakesh, Morocco	Poster session, panel discussion
Conference for Young Scientists "Meteorology, Hydrology and Environment Monitoring"	16-17 November	Kiew, Ukrainia	Brochure article, branding, sponsoring, promotional material
Wissenswerte	28-30 November	Bremen, Germany	Expo stand promotional talks, branding, sponsoring, promotional material
C3S European Climatic Energy Mixes webinar	14 December	Online	Presentations + Q&A
C3S General Assembly	6-10 March 2017	Toulouse, France	Presentations, workshops
EQC workshop	Spring 2017	TBC	Presentations, workshops
Attribution workshop	October 2017	Prague (TBC)	Presentations, workshops
5 th International Reanalysis Conference (with WCRP)	13-17 November 2017	Rome, Italy	Presentations, workshops



Media activity

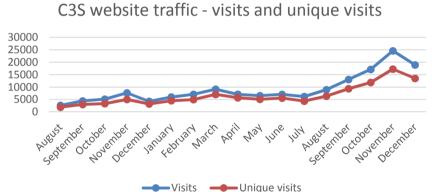


We continue to promote C3S activity to the media – sectoral and mainstream - where appropriate to do so. We have recently experimented with multi-media releases via our Press & PR agency to make information easier for the media to consume. https://ecmwf.prezly.com/cop22-copernicus-europes-eyes-on-earth-observes-a-year-of-extremes#



Number of visitors

Unique visits			Overall visits			
August 2015	1903		August 2015	2642		
September	3007	+58%	September	4423	+67%	
October	3344	+11%	October	5134	+16%	
November	5021	+50%	November	7640	+49%	
December	3217	-36%	December	4261	-44%	
January 2016	4528	+41%	January 2016	5998	+41%	
February	4964	+10%	February	7072	+18%	
March	7043	+42%	March	9122	+29%	
April	5704	-19%	April	7101	-22%	
May	5099	-11%	May	6534	-8%	
June	5580	+9%	June	7049	+8%	
July	4341	-22%	July	6195	-12%	
August	6360	+47%	August	8940	+44%	
September	9342	+47%	September	13050	+46%	
October	11857	+27%	October	17102	+31%	
November	17225	+45%	November	24569	+44%	
December	13485	-22%	December	18897	-23%	



- Visitor numbers increased after the summer lull, peaking in November. Our monthly temperature maps, numerous events and press releases drove a significant amount of traffic to the site.
- The ERA5 test dataset release and its accompanying press release meant the Climate Reanalysis page jumped to the top of the popular pages list in November overtaking the monthly temperature maps.
- The COP22 press release drove significant traffic to the site as well.













Contact us

Search

Search



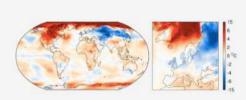
IN FOCUS



#OpenDataHack @ECMWF - explore creative uses of open data

13 Dec 2016

MONTHLY MAPS



Average surface air temperatures for November 2016

November 2016

NEWS



13 Dec 2016 #OpenDataHack @ECMWF - explore creative uses of open data



06 Dec 2016 Report Reassesses Variations in Global Warming



28 Nov 2016 Copernicus at Wissenswerte

This website uses Cookies and Social Media Plugins to improve the user experience. By browsing this