

Proposal study at a glance



Aim: fully exploit AEROSOL and CLOUD ESA CCI data in the context of Earth system model assimilation using the ECMWF 4D-Var system (cloud/aerosol analysis) and the BSC LETKF (ensemble-based) system (dust aerosol analysis)

WPs:

- 1. Dust aerosol analysis with the BSC system
- 2. Cloud/Aerosol analysis with the ECMWF system

Potential follow up study:

3. Evaluation using the ESMValTool and internal tools at BSC/ECMWF

ECVs involved: Aerosol, Cloud, (Soil Moisture, Water Vapour)

European Space Agency



ECMWF system: Copernicus Atmosphere Monitoring Service











Global carbon dioxide and methane monitoring

Climate Modelling Use



Europe

Worldwide

2018 | Slide 3

an Space Agency

ECMWF system: Copernicus Atmosphere Monitoring Service





Climate Modelling Use



Europe

Worldwide

anthropogenic emissions and their trends in support of the Paris Agreement.

Global carbon dioxide and methane monitoring

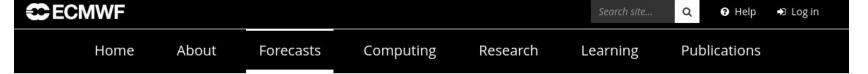
2018 | Slide 4

an Space Agency



ECMWF system: Numerical Weather Prediction and monitoring the Earth system





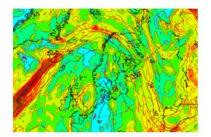
Charts

Datasets

Quality of our forecasts

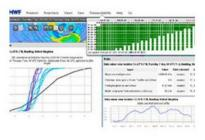
About our forecasts

Access to forecasts









Charts

Our Integrated Forecasting System (IFS) provides forecasts and associated verification at different resolutions and for multiple time ranges. The verification provides essential feedback on the quality of the forecasting system.

Datasets

Real-time and archive forecasts, analyses, climate re-analyses, reforecasts and multi-model datasets.

Real-time datasets

Monitoring of the observing system

We continually monitor the quality and availability of the different components of the global observing system used at ECMWF.

The Integrated Forecasting System

Key characteristics of the Integrated Forecasting System (IFS), documentation on specific areas, and description of our forecasts.

Climate I

= 11









































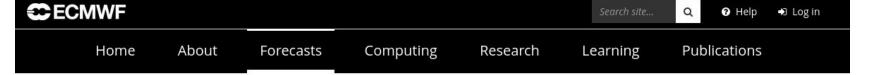






ECMWF system: Numerical Weather Prediction and monitoring the Earth system





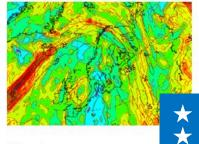
Charts

Datasets

Quality of our forecasts

About our forecasts

Access to forecasts



Our Integrated Forecasting System (IFS) provides forecasts and associated verification at different resolutions and for multiple time ranges. The verification provides essential feedback on the quality of the forecasting system.





d Forecasting

Charts

Real-time and archive forecasts, analyses, climate re-analyses, reforecasts and multi-model datasets.

Real-time datasets

observing system

We continually monitor the quality and availability of the different components of the global observing system used at ECMWF.

System

Key characteristics of the Integrated Forecasting System (IFS), documentation on specific areas, and description of our forecasts.

Climate I













































ECMWF monitoring of cloudy visible radiances

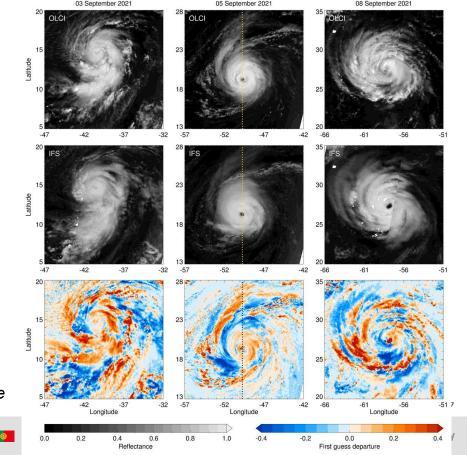


Reflectances from the OLCI observations

short-term IFS predictions

First-guess departures (observations minus model background)

Credits: Liam Steele



Climate Modelling User Group



BSC system: CAMS regional production



EMEP (NO)

X close





Data

About us

What we do








CAMS ENSEMBLE


CHIMERE (FR)

The CAMS European air quality ensemble forecasts welcomes two new state-of-the-art models









MONARCH will contribute also to CAMS regional reanalysis

Credits:

https://atmosphere.copernicus.eu/cams-europeanair-quality-ensemble-forecasts-welcomes-two-newstate-art-models

Climate Modelling User

Starting 15 June, the Copernicus Atmosphere Monitoring Service's (CAIVIS) European air quality forecasts are composed of an ensemble of eleven individual models instead of nine previously.

CMUG | 25-07-2018 | Slide 8



The two new operational systems are MINNI, developed and operated by ENEA (Italy) and the Barcelona Supercomputing Centre's MONARCH (Spain).





BSC system: CAMS regional production



X close

EMEP (NO)



Data

About us

What we do







CAMS ENSEMBLE

The CAMS European air quality ensemble forecasts welcomes

two new state-of-the-art models




currently BSC assimilates in-situ observations



RCH will contribute also

As regional reanalysis



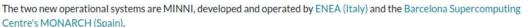
Credits:

*

https://atmosphere.copernicus.eu/cams-europeanair-quality-ensemble-forecasts-welcomes-two-newstate-art-models

Climate Modelling User

Starting 15 June, the Copernicus Atmosphere Monitoring Service's (CAIVIS) European air quality forecasts are composed of an ensemble of eleven individual models instead of nine previously.

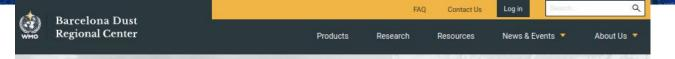




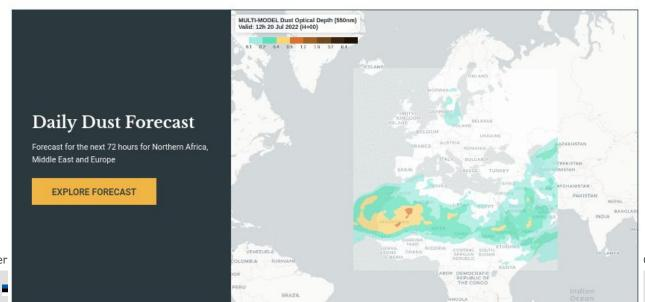


BSC system: WMO dust regional center





WMO SDS-WAS Regional Center for Northern Africa, Middle East and Europe, conducting research and providing operational products



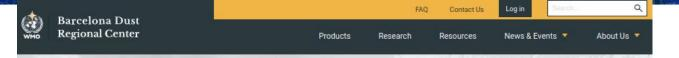
Climate Modelling User



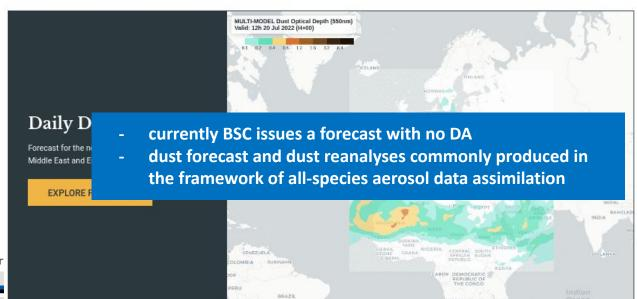


BSC system: WMO dust regional center





WMO SDS-WAS Regional Center for Northern Africa, Middle East and Europe, conducting research and providing operational products



Climate Modelling User

= 11 🗠 :: 9



BSC system: dust regional reanalysis





MONARCH high-resolution reanalysis data set of desert dust aerosol over Northern Africa, the Middle East and Europe

A complete and consistent, four dimensional, regional reconstruction of

desert dust in a recent decade (2007-2016)

Unprecedented **high resolution**: 0.1° x 0.1°

Specific dust observational constraint

- **Uncertainty estimates** in the reanalysis output
- Link to specific air quality and climate services
- **FAIR** data guidelines



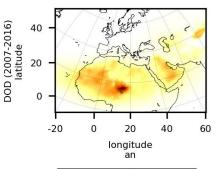


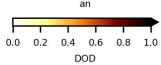












Open access. To request access to the repository, please contact reanalysis.access@bsc.es

License: Creative Commons Attribution 4.0 International (CC BY 4.0). License url: https://creativecommons.org

Dataset PID: http://hdl.handle.net 721,12146 /c6d4a608-5de3-47f6a004-67cb1d498d98

/licenses/by/4.0/

Climate Modelling User Group






















Case study June 2020

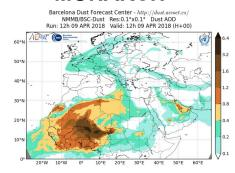


Potential follow up: A variety of aerosol analyses produced for the same study period

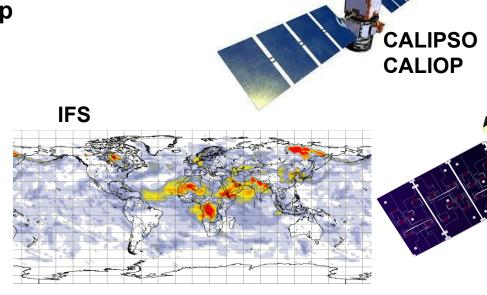
could be inter-compared



MONARCH







CMUG | 25-07-2018 | Slide 13

Sentinel-3

SLSTR



Feasibility of the study w.r.t. the CCI ECV data



Which CCI data sets are required for use in the study?

Are all required data sets expected to be available in time to perform the study?

Climate Modelling User Group





























Proposal study: ECVs involved



Aerosol ECVs:

Aerosol Optical Depth, (Fine mode Aerosol Optical Depth, Absorption Aerosol Optical Depth, Dust Aerosol Optical Depth)

-> aerosol_cci team willing to make available latested improved version

Cloud ECVs:

Cloud Optical Depth, (Cloud Top Height, Cloud Fraction, Ice Water Path, Liquid Water Path)

-> cloud_cci team willing to make available L2 retrievals for the study period (currently published up to 2016 and as Level 3 retrievals)

Optional evaluation tasks: Soil Moisture, Water Vapour ECVs

-> updates to latest version needed (SM) or inclusion of extended period (WV, to cover June 2020)

Climate Modelling User Group



















Feasibility of the study w.r.t. the CCI ECV data



Are the CCI data sets technically suitable for the study?

Climate Modelling User Group



































H geocial Comments	
Geophysical meaning of the satellite product vs. the equivalent model variable	Assumptions on extinction optical properties to link mass concentrations with optical depth (DA observation operator and model diagnostics for evaluation)
Snapshot in time vs. daily average	Model equivalent of the observations are calculated (Level 2 for DA; Level 2 and 3 for evaluation)
Clear sky or seasonal biases	Seasonality will not be analysed. Potential clear sky bias (for aerosol) is not deemed a first priority issue to be tackled. In more general terms, bias in observations and in models is a general issue more often abided than fully solved. Multiple reference data and inter-comparison help
Horizontal resolution	Observation resolution > model resolution -> superobing or thinning (or obs error correlations); Observation resolution < model resolution -> representation error characterization
Vertical resolution	Model information only
Time resolution	Model simulation value closest in time to satellite overpass (Level 2); use of 4DVar and 4D-LETKF
Gaps	Not a technical issue in DA (models cover data gaps). Use only model values collocated with observations.
Stability	Not an issue in relatively short case studies. A potential issue could be mitigated by a simple quality control
Accuracy	Use of observation uncertainty (and balanced model background uncertainty in DA); Multiple reference data and inter-comparison help.

Climate Modelling User Group





































CLOUD/AEROSOL BREAKOUT



Scientific questions:

- What is the impact of using COD and AOD level 2 data on the 4D-Var analysis both for air quality fields and for meteorological variables?
- At which extent and under which assumptions can coarse mode AOD constrain desert dust simulations?
- Are CCI (pixel-level) uncertainties realistic for assimilation applications?
- How well do different analyses obtained by either distinct modeling systems or diverse observational constraints (column-integrated versus profile) compare?

Discussion from the integration meeting:

- How to best deal with observational bias (eg in SLSTR)

























CLOUD/AEROSOL BREAKOUT



- Feasibility of the study w.r.t. the CCI ECV data (mostly fulfilled at the stakeholder meeting with the aerosol and cloud CCI teams - extra slides have all the details)
 - which data sets and version
 - availability
 - technically suitable for the study? (see table on technical aspects)
 - risk analysis





Climate Modelling User Group

























CLOUD/AEROSOL BREAKOUT DISCUSSION



- Thomas: SLSTR fine mode AOD is biased high, therefore coarse AOD, which is planned to be used by BSC for dust assimilation, will be underestimated (total fine)
- Question about the bias of SLSTR: maps of varBC output from ECMWF from SLSTR assimilation to inform BSC's study to use coarse AOD, although it is model-specific and anchored on MODIS and for total AOD.
- SLSTR fine mode is estimated from the pre-defined fine mode size distribution, and is not related to emissions or deposition.
- A comparison with independent obs and analysis could be useful (DOMOS IASI runs)
- Simon wonders about what we mean with: Are CCI (pixel-level) uncertainties

 Climate Moderning Step Group assimilation applications?

 CMUG | 25-07-2018 | Slide 20



















CLOUD/AEROSOL BREAKOUT DISCUSSION



- Enza explained the need to "compromise" in within the constraints of the assimilation and error might need to be adjusted.
- Thomas wonders if the adjustments made to the observation errors (for DA purposes) are something to share and discuss with them.
- Observation uncertainties are binned against differences with AERONET AOD and an histogram is created. A correction derived from this comparison can be applied to the observational error. In a way, they are "validated" with independent observations (true reference) and there is some confidence that they are reasonable.
- First assumption is always to go to observation error provided by the data provider, but not always it can be used meaningfully.











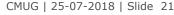
















Extra slides discussed at the stakeholder meeting

Climate Modelling User Group



































Aerosol data products



For **assimilation or evaluation** (June 2020/September 2021 optional)

- Level 2: AOD550, D AOD550, FM AOD550 SU SLSTR (v1.12 data available at https://www.icare.univ-lille.fr/asd-content/archive/?dir=C3S-Aerosols/SLSTR_SU v1.12/L2/ or v1.14 (i.e. an improved version that the aerosol ECV team is willing to make available for this study), D AOD10000 IASI (v9, data available at https://www.icare.univ-lille.fr/asd-content/archive/?dir=C3S-Aerosols/IASI ULB v9/
- AOD550, AAOD550, D AOD550, FM AOD550 ESACCI-L3C AEROSOL-AER PRODUCTS-AATSR ENVISAT-SU v4.3 implemented in ESMValTool, needs update to Swansea ATSR (v4.33) and SLSTR / 3A (v1.12) OR ensemble (ATSR v3.0 and SLSTR / 3A v2.2) v6.1 (data available on ICARE ftp archive)
 Climate Modelling User Group







For assimilation or evaluation (June 2020/September 2021 optional)

- Level 2: COD v3.0 (requested to the cloud ECV team for this study period)
- cod, cth, cfc, iwp, lwp, toa_lwup, toa_lwup_clr, toa_sw_up, toa_swup_clr
 (ESACCI-L3C_CLOUD-CLD_PRODUCTS-AVHRR_*-fv3.0); CCI (L3C monthly)
 already implemented into ESMValTool, adding L3U (daily)

Climate Modelling User Group

CMUG | 25-07-2018 | Slide 24





















Soil moisture and water vapour data products



For optional **evaluation** tasks (June 2020/September 2021 optional)

- sm (ESA CCI SM v07.1 COMBINED); v4.2 of CCI already implemented into ESMValTool – needs update to version v7.1 (daily data available via https://www.esa-soilmoisture-cci.org/)
- tcwv (ESACCI-WATERVAPOUR-L3S-TCWV-*-fv3.1); CCI already implemented into ESMValTool

Climate Modelling User Group

Feasibility of the study w.r.t. the CCI ECV data



Are all required data sets (CCI and external) expected to be available in time to perform the study?

Climate Modelling User Group





Aerosol data products



For assimilation or evaluation (June 2020/September 2021 optional)

- Level 2: AOD550, D_AOD550, FM_AOD550 SU SLSTR (v1.12 data available at https://www.icare.univ-lille.fr/asd-content/archive/?dir=C3S-Aerosols/SLSTR_SU _v1.12/L2/ or v1.14 (i.e. an improved version that the aerosol ECV team is willing to make available for this study), D_AOD10000 IASI (v9, data available at https://www.icare.univ-lille.fr/asd-content/archive/?dir=C3S-Aerosols/IASI_ULB_v9/)
- AOD550, AAOD550, D_AOD550, FM_AOD550
 ESACCI-L3C_AEROSOL-AER_PRODUCTS-AATSR_ENVISAT-SU_v4.3 implemented in ESMValTool, needs update to Swansea ATSR (v4.33) and SLSTR / 3A (v1.12) OR ensemble (ATSR v3.0 and SLSTR / 3A v2.2) v6.1 (data available on ICARE ftp archive)























Cloud data products



For assimilation or evaluation (June 2020/September 2021 optional)

- Level 2: cod (requested to the cloud ECV team for this study period)
- cod, cth, cfc, iwp, lwp, toa_lwup, toa_lwup_clr, toa_sw_up, toa_swup_clr (ESACCI-L3C_CLOUD-CLD_PRODUCTS-AVHRR_*-fv3.0); CCI (L3C monthly) already implemented into ESMValTool, adding L3U (daily)



Climate Modelling User Group





















Soil moisture and water vapour data products



For optional **evaluation** tasks (June 2020/September 2021 optional)

- sm (ESA CCI SM v07.1 COMBINED); v4.2 of CCI already implemented into ESMValTool – needs update to version v7.1 (data available via https://www.esa-soilmoisture-cci.org/)
- tcwv (ESACCI-WATERVAPOUR-L3S-TCWV-*-fv3.1); CCI already implemented into ESMValTool (CDR-2)

Feasibility of the study w.r.t. the CCI ECV data



What is the backup solution in case the CCI data are not made available on time?

Climate Modelling User Group































The CCI data sets (and versions) considered in this study are already all available with two exceptions:

- (a) **COD retrievals** have been published up to 2016 and as Level 3 retrievals
 - samples of COD Level 2 retrievals have been already shared by the ECV team with **ECMWF**
 - a request has been put forward to the ECV team leader for COD retrievals to support the pilot case studies that we propose
 - if this will not be possible by the start of the study, the pilot case study period will be changed to a period when COD retrievals are already publicly available (before 2017)
- (b) **TCWV retrievals** are currently available only up to 2017
 - an extension to cover 2020 globally and 2021 over land is planned in phase 2 of the WV project
 - we have made the validation of TCWV an optional task, depending (also) on data availability within the course of this study









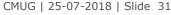














Earth System Model Evaluation Tool



International ESMValTool development team

- 17 funded projects
- 63 institutions
- 203 developers

Righi et al., 2020
Technical overview

Eyring et al., 2020 Large-scale diagnostics

Lauer et al., 2020
Diagnostics for emergent
constraints and future projections

Weigel et al., 2021
Diagnostics for extreme events, regional and impact evaluation



- Tool for fast and easy routine evaluation and analysis of Earth system models including provenance records for all results (traceability and reproducibility)
- Well-established analysis based on peer-reviewed literature
- Many diagnostics and performance metrics covering different aspects of the Earth System (dynamics, radiation, clouds, carbon cycle, chemistry, aerosol, sea-ice, etc.) and their interactions
- Extensive documentation (user guide, peer-reviewed papers, tutorial)
- Supported production of a subset of figures of the IPCC WGI AR6

https://www.esmvaltool.org/

scientific documentation

Climate Modelling User Group



Earth System Model Evaluation Tool

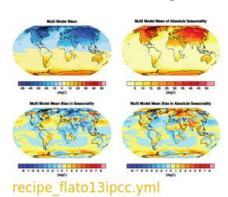





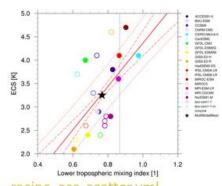
HOME - ESMVALTOOL -TEAM DOWNLOAD

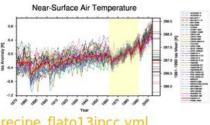
ESMValTool GALLERY » 1

ESMValTool examples









recipe flato13ipcc.yml

































